# SELF-ORGANIZING MAP (SOM) CLUSTERING OF 868 MHZ WIRELESS SENSOR NETWORK NODES BASED ON EGLI PATHLOSS MODEL COMPUTED RECEIVED SIGNAL STRENGTH

Wali Samuel<sup>1</sup> Department of Electrical/Electronic and Computer Engineering University of Uyo <u>samwalliuy@yahoo.com</u> Ozuomba, Simeon<sup>2</sup> Department of Electrical/Electronic and Computer Engineering University of Uyo <u>simeonoz@yahoomail.com</u> <u>simeonozuomba@uniuyo.edu.ng</u> Kalu Constance<sup>3</sup> Department of Electrical/Electronic and Computer Engineering University of Uyo

Abstract— In this paper, Self-Organizing Map (SOM) clustering of 868 MHz wireless sensor network (WSN) nodes based on Egli pathloss model computed Received Signal Strength (RSS) was carried out. The case study WSN consist of 100 sensor nodes that are randomly distributed in a region of 1000 m x 1000 m square region with a base station or LORA gateway device located at the center of the region. Matlab random function was employed in generating the  $(x_i, y_i)$  coordinates of the WSN nodes for i =  $0,2,3,4,\ldots,100$ , where  $(x_0, y_0)$  is for the LORA gateway or base station. Egli path loss model and link budget equation were then used to determine the RSS for each node. The SOM clustering algorithm was used in selecting the cluster head based on RSS range of -65 dBm  $\leq$  RSS  $\leq$  -75 dBm. The results showed that only 16 WSN nodes were selected as cluster heads. Also, the sensor node with RSS value of -73.445 dB and located at a distance of 768.11m from the LORAWAN gateway had the highest number of (10) slave nodes clustered around it.

Keywords— LORA Technology, Self-Organizing Map (SOM), LORAWAN, Clustering, Egli Pathloss Model, Received Signal Strength

### 1.0 Introduction

LORA (Long Range ) technology a growing technology for divers Wireless Sensor Network (WSN) applications [1,2,3,4,5,6,7]. LORA technologies have been tested and deployed in many smart cities applications [8,9,10,11,12]. LORA operates in different frequencies depending on the region where it is employed [13,14,15,16,17]. For the European region, the frequency of 868 MHz applies.

In WSN, energy efficiency is paramount [`8,19,20,21,22]. This is because the sensor nodes which form the greater part of the WSN are mainly battery-powered and energy-limited [23,24,25,26,27,28,29]. As such, approaches for

energy efficient WSN is greatly desired in LORAWAN. other approaches, clustering Among [30, 31,32,33,34,35,36,37,38] of sensor nodes to cluster heads has become one of the most popular approach. The cluster head selection can be based on different parameters such as distance of the nodes from the LORAWAN gateway, the Received Signal Strength (RSS) of the sensor nodes, etc. In this paper, the RSS based approach is adopted. Particularly, because pathloss [39,40,41,42,43,44,5,46] is the key loss factor in the determination of received power, in this paper the EGli path loss model is employed in link budget equation [47,48,49,50,51,52] to determine the RSS for each of the sensor nodes. Then, Self-Organizing Map (SOM) clustering algorithm [53,54,55,56] was used in selecting the cluster heads based on the computed RSS values for a set of 100 sensor nodes. The SOM clustering of the slave nodes to the cluster heads was also performed. The whole computations were carried out in Matlab software. Salient mathematical expressions for the computations are presented along with key simulation data, results and discussion of findings.

## 2. Methodology

LORAWAN operates in the 868 MHz frequency. In this paper, clustering of WSN that operates in the LORA technology frequency band is studied. Self-Organizing Map (SOM) clustering algorithm is used along with received signal strength (RSS) of the WSN nodes to select the cluster heads from a WSN consisting of 100 sensor nodes randomly distributed in a region of 1000 m x 1000 m square region with a base station or LORA gateway device located at the center of the region. Matlab random function is employed in generating the  $(x_i, y_i)$  coordinates of the devices for i = 0,2,3,4,...,100, where  $(x_0, y_0)$  is for the LORA gateway to the node i is given as;

$$d_i = \sqrt{(x_i - x_0)^2 + (y_i - y_0)^2}$$
(1)

The plot of the x-coordinates and y-coordinates of the WSN nodes around the gateway device is shown in Figure 1.

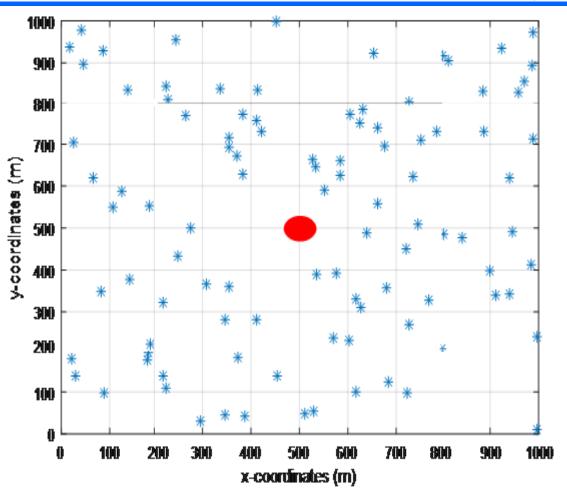


Figure 1; The plot of the x and y coordinate positions of the

 $h_m$  = Height of the mobile station antenna. Unit: meter (m)

The path loss (in dB) according to the Egli model for the node i is given as follows:

d = Distance from base station antenna. Unit: meter (m)

WSN nodes is shown in Figure 2.

 $LP_{E(i)} = (III) = (III)$   $\begin{cases} 20 \log_{10}(f_c) + 40 \log_{10}(d) - 20 \log_{10}(h_b) - 10 \log_{10}(h_m) + 76.3 \text{ for } h_{Hc} \leq Freequency \text{ of transmission. Unit: megahertz} \\ 20 \log_{10}(f_c) + 40 \log_{10}(d) - 20 \log_{10}(h_b) - 10 \log_{10}(h_m) + 85.9 \text{ for } h_m \geq 10 \qquad (MHz) \end{cases}$   $(2) \qquad (2) \qquad The scatter plot with only marker for the pathloss of the pathloss$ 

where

 $h_b$  = Height of the base station antenna. Unit: meter (m)

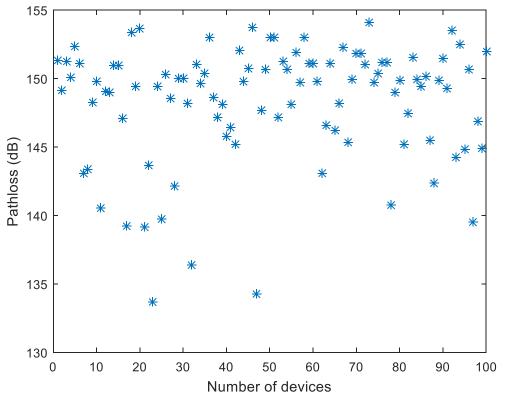


Figure 2; Pathloss of each of the WSN nodes.

The RSS (in dB) for the node i according to the Egli model and link budget is given as follows:

 $RSS_i = EIRP - LP_{E(i)}$  (dB)

(3)

Where EIRP = effective isotropic radiated power given in dB.

The scatter plot with smooth lines and marker for the distance and pathloss of the WSN nodes is shown in Figure 3. Also, the scatter plot with smooth lines and marker for the distance and RSS of the WSN nodes is shown in Figure 4. In order to select the cluster heads, a range of -65 dBm  $\leq$  RSS  $\leq$  -75 dBm is used as shown in Figure 5.

-Pathloss (dB) Distance (m) 1400 160 1200 155 1000 **E**800 Distance 000 002 002 00 Pat 135 0 130 0 100 Device Number

Figure 3 The scatter plot with smooth lines and marker for the distance and pathloss of the WSN nodes

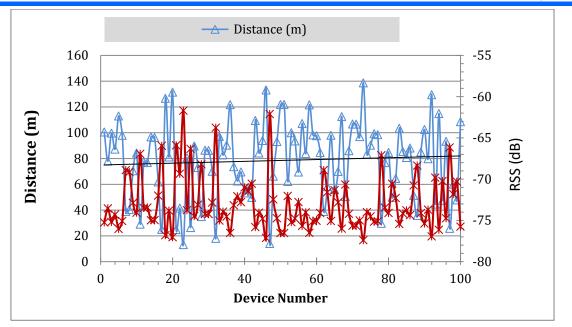


Figure 4 The scatter plot with smooth lines and marker for the distance and pathloss of the WSN nodes

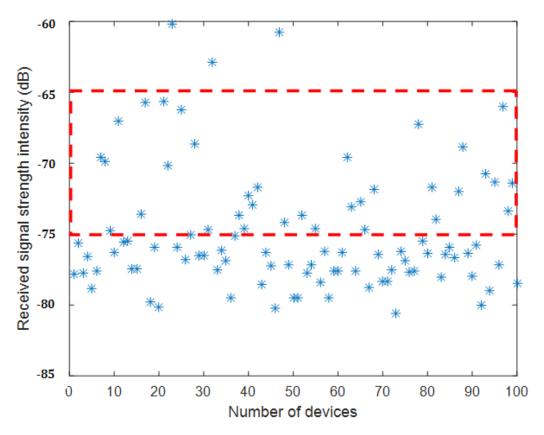


Figure 5; The RSSI range of  $-65 \text{ dBm} \le \text{RSS} \le -75 \text{ dBm}$  for cluster head selection

The SOM algorithm was implemented in Matlab for the selection of cluster heads from the 100 WSN nodes based on the RSSI range of -65 dBm  $\leq$  RSS  $\leq$  -75 dBm. The SOM environment in Matlab is shown in Figure 6 and the snapshot of the MATLAB program simulated in obtaining the results is shown in Figure 7.

Welcome to the Neural Clustering app. Solve a clustering problem with a self-organizing map (SOM) network. Introduction Neural Network In clustering problems, you want a neural network to group data by SOM Layer Output similarity. Input For example: market segmentation done by grouping people according to their buying patterns; data mining can be done by partitioning data into related subsets; or bioinformatic analysis such as grouping genes with related expression patterns. A self-organizing map (selforgmap) consists of a competitive layer which The Neural Clustering app will help you select data, create and train a can classify a dataset of vectors with any number of dimensions into as network, and evaluate its performance using a variety of visualization tools. many classes as the layer has neurons. The neurons are arranged in a 2D topology, which allows the layer to form a representation of the distribution and a two-dimensional approximation of the topology of the dataset. The network is trained with the SOM batch algorithm (trainbu, learnsomb).



Figure 7: The snapshot of the MATLAB program simulated in obtaining the results.

#### **3. Results and Discussion**

The outcome of the clustering performed with the SOM algorithm is shown in Figure 8 and Table 1. Specifically, Figure 8 shows the SOM topology with 16 cluster heads selected by the SOM cluster algorithm along with the node number of the cluster heads. The results of the clustering of

the cluster slaves to the cluster heads performed by the SOM clustering algorithm are shown in Figure 9. Specifically, Figure 9 and Table 1 show the 16 cluster heads selected by the SOM cluster algorithm along with the number of slave nodes clustered around each of the cluster heads.

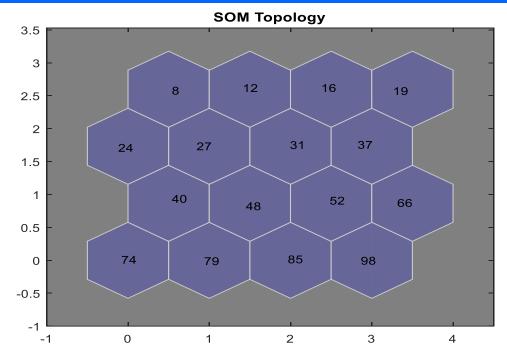


Figure 8; The SOM topology with 16 cluster heads selected by the SOM cluster algorithm along with the node or device number of the cluster heads .

Table 1; The 16 cluster heads selected by the SOM cluster algorithm along with the node or device number of the cluster heads and the number of slave nodes clustered around each of the cluster heads

Cluster heads number	Device number	x-coordinates	y-coordinates	Resultant distance	pathloss	RSSI	Number of cluster slaves
1	8	142.19	378.19	404.03	143.4	-69.153	4
2	12	725.78	269.05	774.04	149.05	-73.497	6
3	16	571.03	236.44	618.04	147.09	-71.993	7
4	19	265.32	766.92	811.52	149.46	-73.813	8
5	24	640.12	489.76	805.99	149.4	-73.767	5
6	27	723.17	99.09	729.93	148.54	-73.105	4
7	31	627.35	311.94	700.62	148.18	-72.831	5
8	37	383.31	628.92	736.52	148.61	-73.165	7
9	40	530.05	54.617	532.86	145.8	-71.002	8
10	48	535.66	390	662.6	147.7	-72.458	5
11	52	66.946	618.34	621.95	147.15	-72.035	2
12	66	616.44	330.42	699.42	148.17	-72.819	4
13	74	766.83	327.76	833.94	149.69	-73.995	9
14	79	680.18	356.87	768.11	148.98	-73.445	10
15	85	551.79	590.61	808.27	149.42	-73.786	8
16	98	125.65	588.21	601.48	146.85	-71.811	8

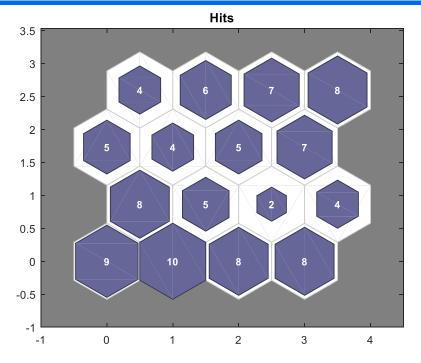


Figure 9; The 16 cluster heads selected by the SOM cluster algorithm along with the number of slave nodes clustered around each of the cluster heads

### 4. Conclusion

Cluster head selection for LORAWAN network is studied. The network operates at 868 MHz (for European region).

The Cluster head selection is implemented using self organizing map (SOM) clustering algorithm tool in Matlab software. Specifically, Egli path loss model and link budget equation were used to determine the received signal strength which was then used to select the cluster heads from a set of 100 sensors nodes. The results showed that only 16 cluster heads were selected by the SOM algorithm based on the RSS range of -65 dBm  $\leq$  RSS  $\leq$  -75 dBm.

#### References

- 1) Ertürk, Mehmet Ali, et al. "A Survey on LoRaWAN Architecture, Protocol and Technologies." *Future Internet* 11.10 (2019): 216.
- 2) Polonelli, Tommaso, et al. "A lorawan wireless sensor network for data center temperature monitoring." *International Conference on Applications in Electronics Pervading Industry, Environment and Society.* Springer, Cham, 2018.
- Sundaram, Jothi Prasanna Shanmuga, Wan Du, and Zhiwei Zhao. "A survey on lora networking: Research problems, current solutions, and open issues." *IEEE Communications Surveys & Tutorials* 22.1 (2019): 371-388.
- 4) Saari, Mika, et al. "LoRa—A survey of recent research trends." 2018 41st International Convention on Information and Communication Technology, Electronics and Microelectronics (MIPRO). IEEE, 2018.

- 5) Borrero, Juan D., and Alberto Zabalo. "An Autonomous Wireless Device for Real-Time Monitoring of Water Needs." *Sensors* 20.7 (2020): 2078.
- Ameloot, Thomas, Patrick Van Torre, and Hendrik Rogier. "A compact low-power lora iot sensor node with extended dynamic range for channel measurements." *Sensors* 18.7 (2018): 2137.
- 7) Grosar, Jernej. *Meritev pokritja in prodora signala nizkoenergijskega prostranega omrežja*. Diss. Univerza v Ljubljani, 2017.
- Andrade, Roberto Omar, and Sang Guun Yoo. "A comprehensive study of the use of LoRa in the development of smart cities." *Applied Sciences* 9.22 (2019): 4753.
- 9) Basford, Philip J., et al. "LoRaWAN for smart city IoT deployments: A long term evaluation." *Sensors* 20.3 (2020): 648.
- 10) Sandoval, Ruben M., Antonio-Javier Garcia-Sanchez, and Joan Garcia-Haro. "Performance optimization of LoRa nodes for the future smart city/industry." *EURASIP Journal on Wireless Communications and Networking* 2019.1 (2019): 1-13.
- 11) Wang, Bin. "Realize Smart City Applications with LoRaWAN Network." (2019).
- 12) Queralta, J. Peña, et al. "Comparative study of LPWAN technologies on unlicensed bands for M2M communication in the IoT: Beyond LoRa and LoRaWAN." *Procedia Computer Science* 155 (2019): 343-350.

- 13) Augustin, Aloÿs, et al. "A study of LoRa: Long range & low power networks for the internet of things." *Sensors* 16.9 (2016): 1466.
- 14) Lauridsen, Mads, et al. "Interference measurements in the European 868 MHz ISM band with focus on LoRa and SigFox." 2017 IEEE Wireless Communications and Networking Conference (WCNC). IEEE, 2017.
- 15) RAHMAN, MD ASHIQUR. "TIME-AND FREQUENCY-ASYNCHRONOUS ALOHA FOR ULTRA NARROWBAND COMMUNICATIONS." (2020).
- 16) Morgado, António, et al. "A survey of 5G technologies: regulatory, standardization and industrial perspectives." *Digital Communications and Networks* 4.2 (2018): 87-97.
- 17) Gaelens, Johnny, et al. "LoRa mobile-to-basestation channel characterization in the Antarctic." *Sensors* 17.8 (2017): 1903.
- Tang, MingJian, Jinli Cao, and Xiaohua Jia. "Efficient power management for Wireless Sensor Networks: A data-driven approach." 2008 33rd IEEE Conference on Local Computer Networks (LCN). IEEE, 2008.
- 19) Tahir, Muhammad, et al. "On adaptive energy-efficient transmission in wsns." International Journal of Distributed Sensor Networks 9.5 (2013): 923714.
- 20) Tahir, Muhammad, et al. "On adaptive energy-efficient transmission in wsns." *International Journal of Distributed Sensor Networks* 9.5 (2013): 923714.
- 21) Ez-Zazi, Imad, Mounir Arioua, and Ahmed El Oualkadi. "On the design of coding framework for energy efficient and reliable multi-hop sensor networks." *Procedia Computer Science* 109 (2017): 537-544.
- 22) Rana, Keyur, and Mukesh Zaveri. "Energyefficient routing for wireless sensor network using genetic algorithm and particle swarm optimisation techniques." *International Journal of Wireless and Mobile Computing* 6.4 (2013): 392-406.
- 23) Zhao, Xiaoqiang, et al. "Routing Protocol for Heterogeneous Wireless Sensor Networks Based on a Modified Grey Wolf Optimizer." *Sensors* 20.3 (2020): 820.
- 24) Matin, Mohammad Abdul, and M. M. Islam. "Overview of wireless sensor network." *Wireless Sensor Networks-Technology and Protocols* (2012): 1-3.
- 25) Pinto, Alex, et al. "Power optimization for wireless sensor networks." *Wireless Sensor Networks/Book 2* (2012).

- 26) Soua, Ridha, and Pascale Minet. "A survey on energy efficient techniques in wireless sensor networks." 2011 4th Joint IFIP Wireless and Mobile Networking Conference (WMNC 2011). IEEE, 2011.
- 27) Rahhala, Hosam, and Rabie A. Ramadan. "A Novel Multi-Threshold Energy (MTE) Technique for Wireless Sensor Networks." *Procedia Computer Science* 65 (2015): 25-34.
- 28) Sethi, Pallavi, and Smruti R. Sarangi. "Internet of things: architectures, protocols, and applications." *Journal of Electrical and Computer Engineering* 2017 (2017).
- 29) Liu, Qi, et al. "Grid routing: an energy-efficient routing protocol for WSNs with single mobile sink." *International Journal of Sensor Networks* 25.2 (2017): 93-103.
- 30) Nwaogu Onyeyirichi E., Ozuomba Simeon and Kalu Constance, "Development of Self-Organizing Map Clustering Algorithm for Relay Selection in High Density Long Term Evolution Networks", Science and Technology Publishing (SCI & TECH)
- 31) Akila, I. S., S. V. Manisekaran, and S. V. Venkatesan. "Modern Clustering Techniques in Wireless Sensor Networks." Wireless Sensor Networks—Insights and Innovations; Sallis, PJ; Ed.; InTech Open: London, UK (2017): 141-156.
- 32) Florence Kingsley Atakpo, Ozuomba Simeon and Stephen Bliss Utibe-Abasi, "А COMPARATIVE ANALYSIS OF SELF-ORGANIZING MAP AND K-MEANS MODELS FOR SELECTION OF CLUSTER HEADS IN DEVICE-TO-DEVICE **OUT-OF-BAND** COMMUNICATION "Journal of Multidisciplinary Engineering Science Studies (JMESS)
- 33) Sasikumar, P., and Sibaram Khara. "K-means clustering in wireless sensor networks." 2012 Fourth international conference on computational intelligence and communication networks. IEEE, 2012.
- 34) Jan, Bilal, et al. "Energy efficient hierarchical clustering approaches in wireless sensor networks: A survey." Wireless Communications and Mobile Computing 2017 (2017).
- 35) Ozuomba Simeon "APPLICATION OF K-MEANS CLUSTERING ALGORITHM FOR SELECTION OF RELAY NODES IN WIRELESS SENSOR NETWORK" Journal of Multidisciplinary Engineering Science and Technology (JMEST)
- 36) Geetha, V. A., Pranesh V. Kallapur, and Sushma Tellajeera. "Clustering in wireless

sensor networks: Performance comparison of leach & leach-c protocols using ns2." *Procedia Technology* 4 (2012): 163-170.

- 37) Ezenkwu, Chinedu Pascal, Simeon Ozuomba, and Constance Kalu. "Application of K-Means algorithm for efficient customer segmentation: a strategy for targeted customer services." (2015).
- 38) Chuang, Po-Jen, Sheng-Hsiung Yang, and Chih-Shin Lin. "Energy-efficient clustering in wireless sensor networks." *International Conference on Algorithms and Architectures for Parallel Processing*. Springer, Berlin, Heidelberg, 2009.
- 39) Ozuomba, S., Enyenihi, J., & Rosemary, N. C. (2018). Characterisation of Propagation Loss for a 3G Cellular Network in a Crowded Market Area Using CCIR Model. *Review of Computer Engineering Research*, 5(2), 49-56.
- 40) Cama-Pinto, Dora, et al. "Path loss determination using linear and cubic regression inside classic tomato а greenhouse." International journal of environmental research and public health 16.10 (2019): 1744.
- 41) Njoku Chukwudi Aloziem, Ozuomba Simeon, Afolayan J. Jimoh (2017) Tuning and Cross Validation of Blomquist-Ladell Model for Pathloss Prediction in the GSM 900 Mhz Frequency Band, *International Journal of Theoretical and Applied Mathematics, Journal*: Environmental and Energy Economics
- 42) Lopez-Iturri, Peio, et al. "Radio Channel Characterization in Dense Forest Environments for IoT-5G." *Multidisciplinary Digital Publishing Institute Proceedings*. Vol. 4. No. 1. 2018.
- 43) Akaninyene B. Obot, Ozuomba Simeon and Afolanya J. Jimoh (2011); "Comparative Analysis Of Pathloss Prediction Models For Urban Macrocellular" Nigerian Journal of Technology (NIJOTECH) Vol. 30, No. 3, October 2011, PP 50 - 59
- 44) Ozuomba, Simeon, Enyenihi Henry Johnson, and Emmanuel Nsese Udoiwod. "Application of Weissberger Model for Characterizing the Propagation Loss in a Gliricidia sepium Arboretum." (2018).
- 45) Tokunou, Tatsuki, Ryouhei Yamane, and Toshihiko Hamasaki. "Near earth propagation loss model in forest for low power wireless sensor network." 2017 USNC-URSI Radio Science Meeting (Joint with AP-S Symposium). IEEE, 2017.
- 46) Akinbolati, A., and M. O. Ajewole. "Investigation of path loss and modeling for

digital terrestrial television over Nigeria." *Heliyon* 6.6 (2020): e04101.

- 47) Ozuomba, Simeon, Constance Kalu, and Akaninyene B. Obot. "Comparative Analysis of the ITU Multipath Fade Depth Models for Microwave Link Design in the C, Ku, and Ka-Bands." *Mathematical and Software Engineering* 2.1 (2016): 1-8.
- 48) Goshwe, N. Y., J. Orinya, and G. A. Igwue. "Prediction of Path loss Estimate for a Frequency Modulation (FM) Station Using Basic Transmission Loss Model." *Global Journal of Engineering Research* 12 (2013): 69-75.
- 49) Ozuomba, Simeon (2019) EVALUATION OF OPTIMAL TRANSMISSION RANGE OF WIRELESS SIGNAL ON DIFFERENT TERRAINS BASED ON ERICSSON PATH LOSS MODEL
- 50) Ozuomba, Simeon (2019) ANALYSIS OF EFFECTIVE TRANSMISSION RANGE BASED ON HATA MODEL FOR WIRELESS SENSOR NETWORKS IN THE C-BAND AND KU-BAND, Journal of Multidisciplinary Engineering Science and Technology (JMEST)
- 51) Akpaida, V. O. A., et al. "Determination of an outdoor path loss model and signal penetration level in some selected modern residential and office apartments in Ogbomosho, Oyo State, Nigeria." *Journal of Engineering Research and Reports* 1.2 (2018): 1-25.
- 52) Akaninyene B. Obot, Ozuomba Simeon and Kingsley M. Udofia (2011); "Determination Of Mobile Radio Link Parameters Using The Path Loss Models" NSE Technical Transactions, A Technical Journal of The Nigerian Society Of Engineers, Vol. 46, No. 2, April - June 2011, PP 56-66.
- 53) Lee, SangHak, JuneJae Yoo, and TaeChoong Chung. "Distance-based energy efficient clustering for wireless sensor networks." *29th Annual IEEE International Conference on Local Computer Networks*. IEEE, 2004.
- 54) Lee, SangHak, and TaeChoong Chung. "Data aggregation for wireless sensor networks using self-organizing map." *International Conference on AI, Simulation, and Planning in High Autonomy Systems.* Springer, Berlin, Heidelberg, 2004.
- 55) Vesanto, Juha, and Esa Alhoniemi. "Clustering of the self-organizing map." *IEEE Transactions on neural networks* 11.3 (2000): 586-600.
- 56) Kalteh, Aman Mohammad, Peder Hjorth, and Ronny Berndtsson. "Review of the selforganizing map (SOM) approach in water

resources: Analysis, modelling and application." *Environmental Modelling & Software* 23.7 (2008): 835-845.

- 57) Roslee, Mardeni Bin, and Kok Foong Kwan. "Optimization of Hata propagation prediction model in suburban area in Malaysia." *Progress in Electromagnetics Research* 13 (2010): 91-106.
- 58) Joseph, Isabona, and C. C. Konyeha. "Urban area path loss propagation prediction and optimisation using hata model at 800mhz." *IOSR Journal of Applied Physics (IOSR-JAP)* 3.4 (2013): 8-18.
- 59) Mardeni, R., and T. Siva Priya. "Optimised COST-231 Hata models for WiMAX path loss prediction in suburban and open urban environments." *Modern Applied Science* 4.9 (2010): 75.